

Square Lake Subarea Plan

Stakeholder Committee Meeting # 1 – December 17, 2020









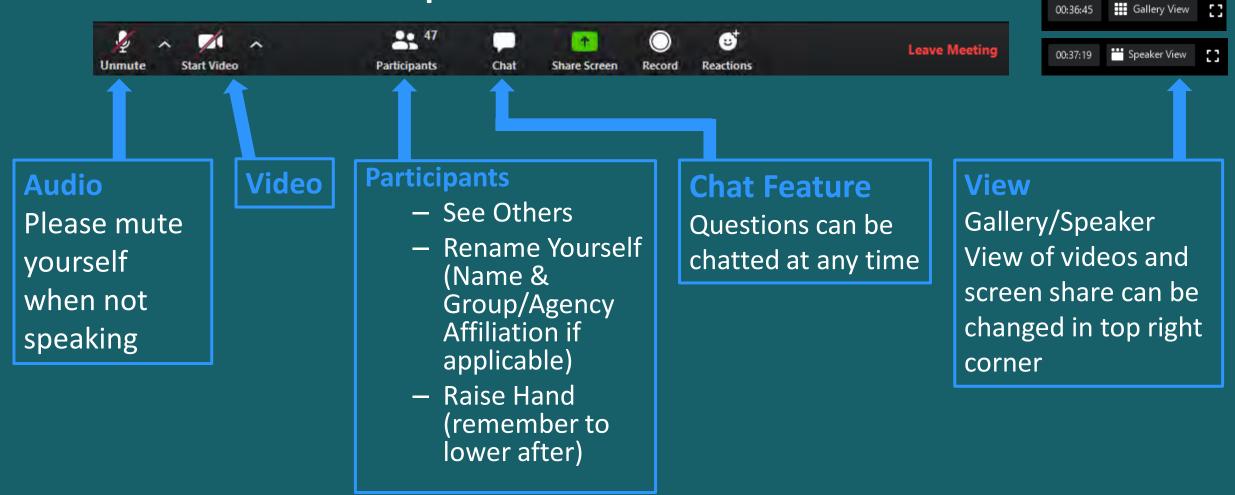
Meeting Agenda

- 2:00 2:10Welcome / Project Team Intros / Agenda Review
- 2:10 2:30 Stakeholder Committee Member Introductions
 - Why were you interested in being on this committee?
- 2:30 2:45 Role and Scope of the Square Lake Subarea Plan / Role and Responsibilities of Stakeholder Committee Members
- 2:45 2:50 5-Minute Break
- 2:50 3:55Strengths, Weaknesses, Opportunities and Threats exercise
- 3:55 4:00Next Steps / Meeting Close

How to use



Black menu bar at top or bottom of screen:



Project Team Introductions









Introductions – Org Chart by Expertise





Project Management



Future Land Use, **Zoning & TOD**



Open Space





Infrastructure





Environmental and Floodplain





Stakeholder Committee Member Introductions









Role and Scope of the Subarea Plan









Role of a Subarea Plan

- To establish a community & stakeholder led vision for a specific geographic location to help guide development and infrastructure investment for the next ~20 years.
- To strategically align investments to contribute to County and Citywide community amenity needs
- To identify neighborhood assets and character that should be preserved or enhanced as the plan is implemented

W 58TH WAY CITY OF ARVADA RALSTON RD W 53RD AVE W 53RD AVE ST CLAIR PL W 52ND PL **SQUARE LAKE SUBAREA PLAN BASE MAP** ---- County Limits Freight Rail Line Park/Open Space Gold Line Commuter Rail Flood Zone Gold Line Rail Station MIG CHYOFARVADA ADMISCOUNTY

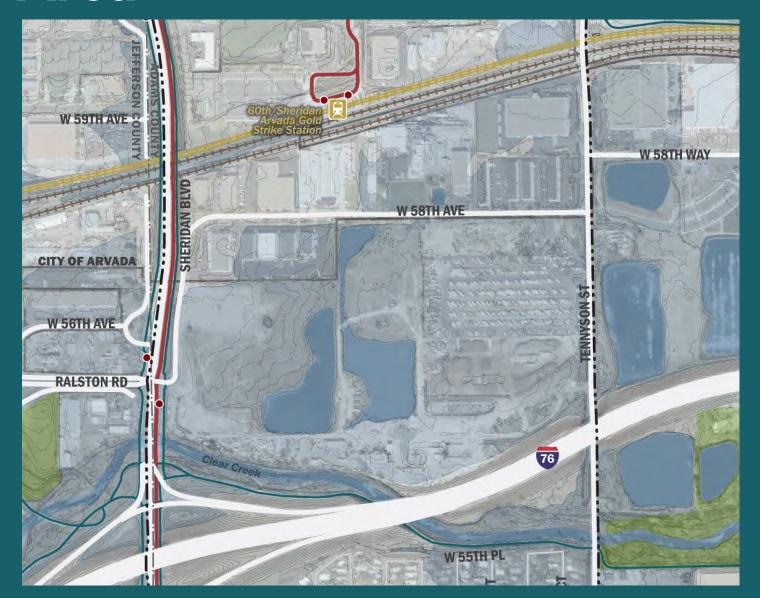
Project Scope and Character Areas

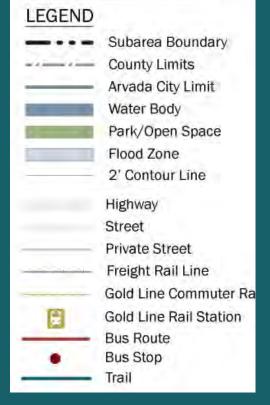
G-Line Area



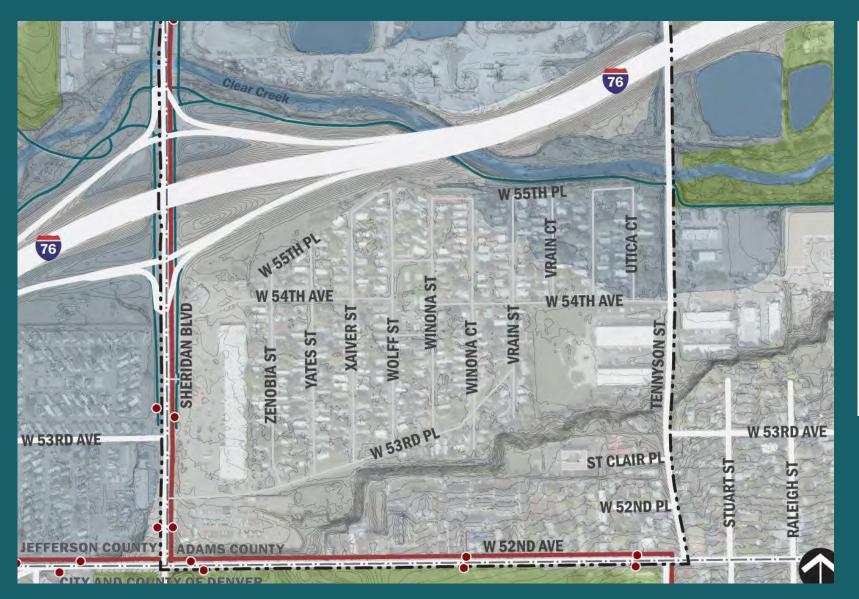


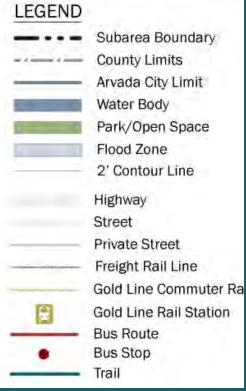
Central Area





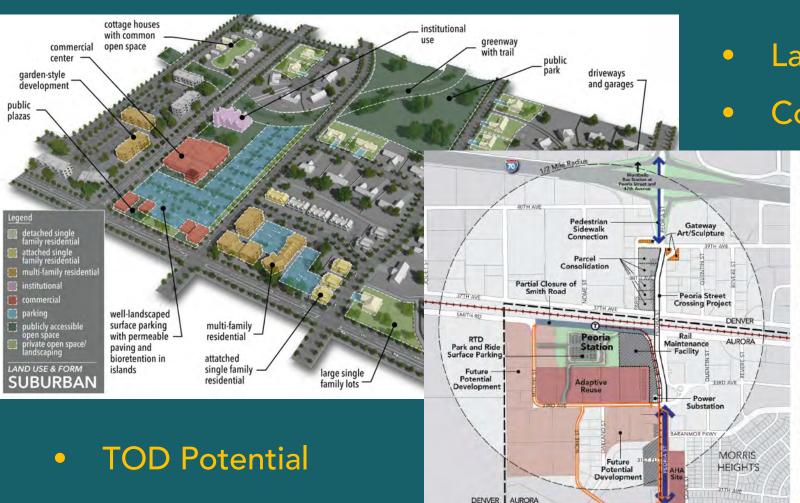
Southern Area





Scope of Subarea Plan

Future Land Use, Zoning and Transit-Oriented Development




- Land Use Opportunity
- Community Character






Scope of Subarea Plan Open Space



Connecting to and enhancing networks

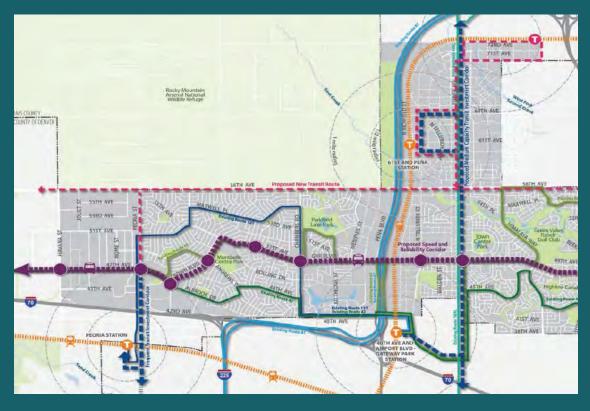
Leveraging Existing Assets



Scope of Subarea Plan

Infrastructure – Streets, Drainage, Sidewalk Network, Utility Gaps and Transportation Corridors





Ralston Road Connectivity and Impacts

Scope of Subarea Plan

Environmental and Floodplain



FEMA remapping efforts along Clear Creek



- Public and Stakeholder Engagement
 - Stakeholder Committee Meetings (6)
 - o Public Open Houses (3)
 - Technical Advisory Committee Meetings (6)
 - City and County Planning Commissions and County Board of County Commissioners Study Sessions (1 for each)

Stakeholder Committee Meetings

- 1. Vision, Goals, Values, SWOT
- 2. Preliminary Land Use Scenarios, Infrastructure Visioning
- 3. Preferred Land Use Scenario & Infrastructure
- 4. Open Space, Environmental
- 5. Draft Recommendations & Strategy Development
- 6. Final Draft Plan



Public Open Houses

- Project Introduction,
 Vision, Goals, Values,
 SWOT
- 2. Plan Framework Elements
- 3. Draft Plan Recommendations



Technical Advisory Committee Meetings

- Additional opportunity to bring in key subject matter experts from City and County Staffs to aid in concept & recommendation development
- Work Session Oriented



Study Sessions

- City of Arvada Planning
 Commission
- Adams County Planning
 Commission
- Adams County Board of County Commissioners (BoCC)



Project Timeline

Project Management

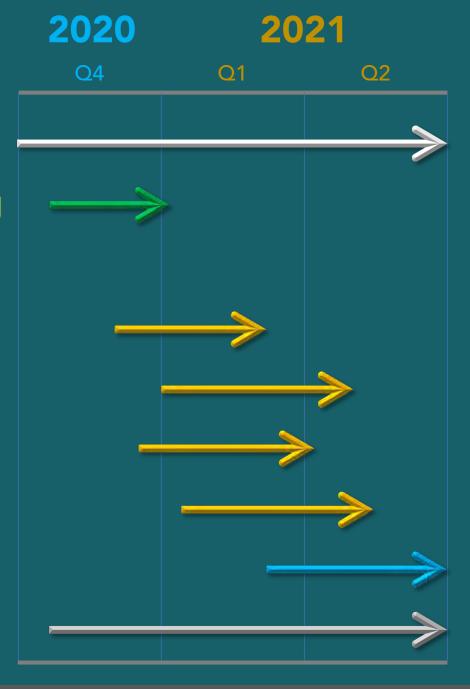
Inventory and Information Gathering

Plan Framework and Needs Analysis

- Land-Use, Zoning and TOD
- Open Space
- Infrastructure
- Environmental and Floodplain

Draft and Final Subarea Plan

Public and Stakeholder Engagement



Roles and Responsibilities of Stakeholder Committee Members









Stakeholder Committee Member Roles and Responsibilities

- Engage in respectful, thoughtful dialogue with other Stakeholder
 Committee Members throughout the planning process
- Provide input and feedback on draft research, analysis, graphics, and reports throughout the planning process
- Serve as an ambassador for the Stakeholder Committee and the planning process, including providing formal and informal updates to friends, co-workers, and other residents throughout the process

Stakeholder Committee Member Roles and Responsibilities

- Contribute to at least one formal open house event throughout the planning process (Subject to COVID restrictions and protocols)
- Assist in the distribution of digital collateral and promotions via email
- Provide feedback, guidance and support throughout the documentation and adoption process, including attendance at one or more briefings and hearings

5-Minute Break









Strengths, Weaknesses, Opportunities and Threats (SWOT) Exercise

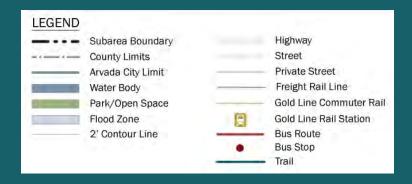






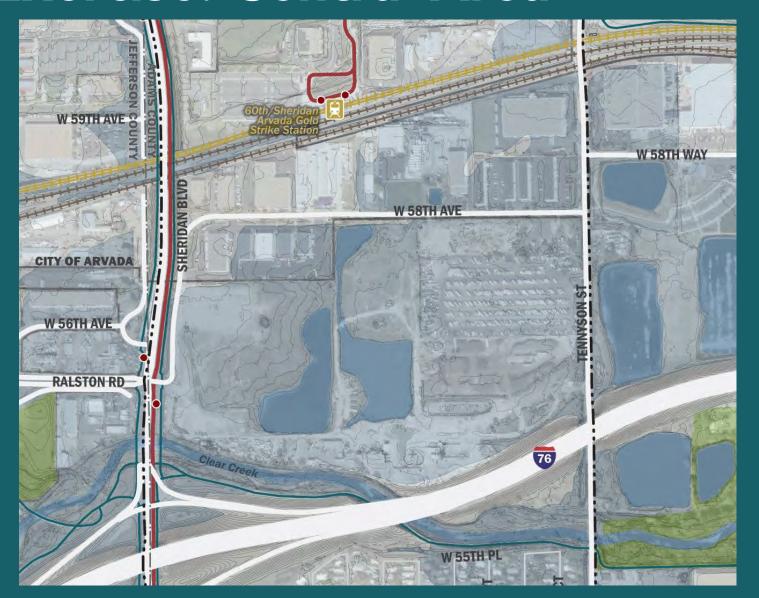


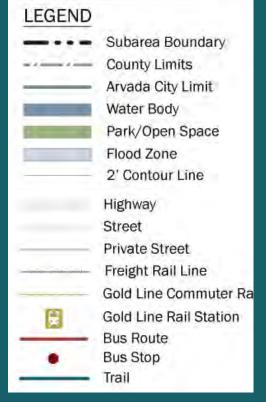
SWOT Exercise: G-Line Area





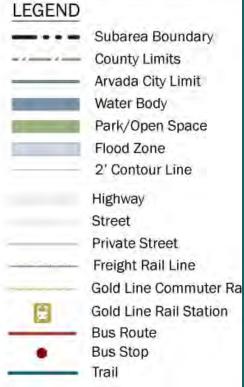
SWOT Exercise: Central Area





SWOT Exercise: Southern Area





Next Steps











Square Lake Subarea Plan

Stakeholder Committee Meeting # 1 – December 17, 2020







