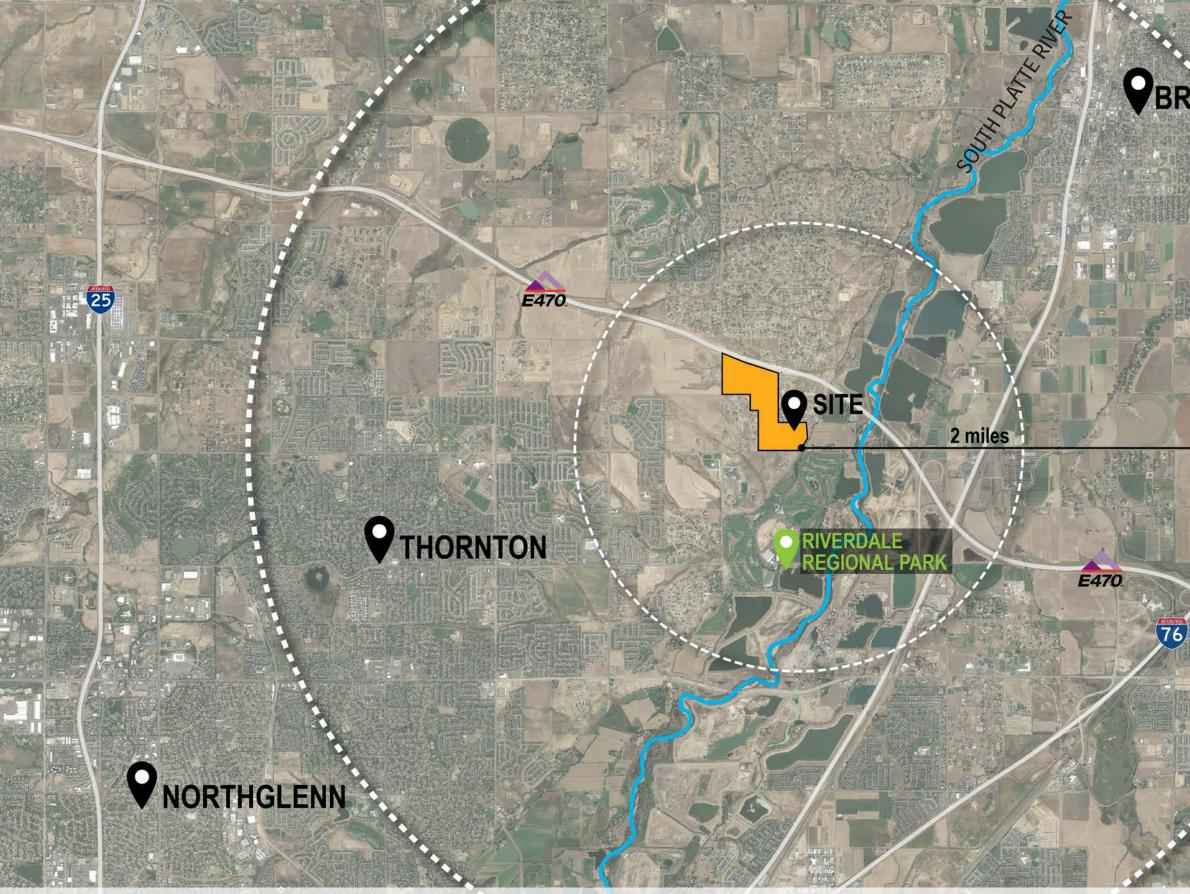
RIVERDALE BLUFFS OPEN SPACE MASTER PLAN



VICINITY MAP



RIVERDALE BLUFFS OPEN SPACE MASTER PLAN

BRIGHTON





5 miles

September 16, 2020

ada ar

PROJECT BACKGROUND

 Adams County purchased the Riverdale Bluffs property in 2012 Purchase was funded by: Adams County Open Space Sales Tax and Great Outdoors Colorado

- The Riverdale Bluffs site is 183-acres, at 136th Ave & Riverdale Rd
- The site is covered by a conservation easement
- The site offers:
 - Natural areas
 - Interesting topography
 - Views of downtown Denver and mountains
 - Close to South Platte Greenway

RIVERDALE BLUFFS OPEN SPACE MASTER PLAN

INTRODUCTION VIDEO

RIVERDALE BLUFFS OPEN SPACE MASTER PLAN

PLANNING PROCESS



RIVERDALE BLUFFS OPEN SPACE MASTER PLAN

FINAL MASTER PLAN released online publicacion en linea

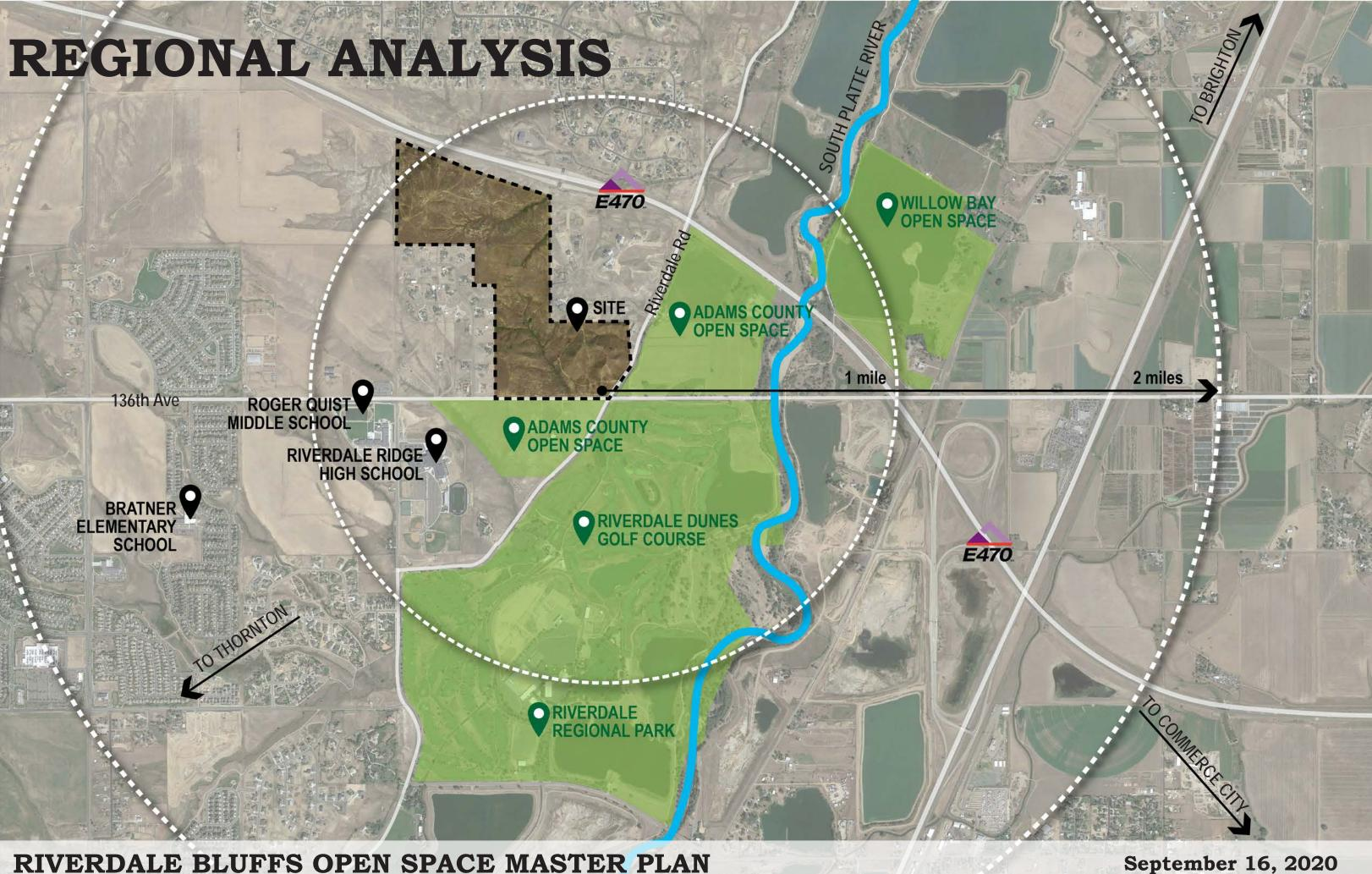
APRIL 2021 ABRIL DE 2021

GOALS FOR THIS MEETING

- Get to know the site
- Discuss possible activities / improvements
- Learn about next steps
- Complete survey (after the meeting)

RIVERDALE BLUFFS OPEN SPACE MASTER PLAN





RIVERDALE BLUFFS OPEN SPACE MASTER PLAN

SLOPE

min the m



- Ro

177

200

20 200

ALL A

136th Ave



VEGETATION & DRAINAGE

DEGRADED GRASSLAND SHORTGRASS PRAIRIE MIXED GRASSLAND DRAINAGE AREAS

RIVERDALE BLUFFS OPEN SPACE MASTER PLAN

SURROUNDING LAND USES

RESIDENTIAL OPEN SPACE PROPERTY AGRICULTURAL / UNDEVELOPED HIGHWAY (E-470)

RIVERDALE BLUFFS OPEN SPACE MASTER PLAN

KEY SITE FEATURES

BLUFFS VIEWS TO SOUTH PLATTE VALLEY AND DOWNTOWN DENVER VIEWS TO MOUNTAINS LONG VIEW OF PRAIRIE NOISE IMPACTS POSSIBLE NEIGHBORHOOD ACCESS POTENTIAL MAIN ACCESS









RIVERDALE BLUFFS OPEN SPACE MASTER PLAN



RIVERDALE BLUFFS OPEN SPACE MASTER PLAN



RIVERDALE BLUFFS OPEN SPACE MASTER PLAN

THE Y I Y











RIVERDALE BLUFFS OPEN SPACE MASTER PLAN

KEY TAKEAWAYS

- open views in and out of the site
- visually sensitive site
- dramatic topography and views
- areas with steep slopes
- opportunities for different trail types
- limited access
- conservation easement limits possible uses
- uses need to be compatible with open space character
- prairie grass vegetation
- lots of weeds

RIVERDALE BLUFFS OPEN SPACE MASTER PLAN





youth/children biking

mountain biking

TRAILS

RIVERDALE BLUFFS OPEN SPACE MASTER PLAN





walking/hiking

running

TRAILS

RIVERDALE BLUFFS OPEN SPACE MASTER PLAN



challenge stair climbing




horseback riding

TRAILS

RIVERDALE BLUFFS OPEN SPACE MASTER PLAN



small picnic area (1-2 picnic tables)



large group picnic area (4+ picnic tables) zona de picnic de grupal

PICNICKING

RIVERDALE BLUFFS OPEN SPACE MASTER PLAN



RIVERDALE BLUFFS OPEN SPACE MASTER PLAN



OVERLOOKS



art

INTERPRETIVE & ART

RIVERDALE BLUFFS OPEN SPACE MASTER PLAN





RIVERDALE BLUFFS OPEN SPACE MASTER PLAN

port-a-let enclosure

RESTROOMS / *BAÑOS*

NEXT STEPS



RIVERDALE BLUFFS OPEN SPACE MASTER PLAN

FINAL MASTER PLAN released online

publicacion en linea

APRIL 2021 ABRIL DE 2021





RIVERDALE BLUFFS OPEN SPACE

